

**Bowen Station Park:** Restroom, playground equipment, signage, landscaping and other amenities

**Burgis Park:** Trail and sidewalk improvements and a new drinking fountain

**City Campus:** Splash pad, playground, plaza, shelters, stage, event lawn, parking, restrooms, additional parking and other amenities

#### **Community Recreation Center:**

Approximately 50,000 square feet of year-round indoor, multigenerational programming and recreation space on the City campus

**Covenant Park Phase 1:** Trails, sports fields, event lawn, lighting and infrastructure to support future growth East Paris Nature Park:

Trail improvements, signage and other amenities

Home Acres Park: Skate park improvements, shade shelters, lighting, signage, landscaping and other amenities

Jaycee Park: New restroom/program building, additional parking, disc golf improvements and other amenities

Kellogg Woods Park: Restrooms, softball/baseball field improvements, lighting and landscaping

**Northeast Park:** Restrooms, playground, splash pad, landscaping and other amenities

**Old Farm Park:** Parking improvements, playground, shelter and other amenities

**Paris Park:** Trail improvements and signage

**Pinewood Park:** Splash pad improvements, pickleball courts, a new restroom, shade shelters, landscaping and other amenities

Rondo Street Station Park: Playground, bicycle rack and repair center, signage, landscaping and other amenities

**Stanaback Park:** Playground, parking improvements, signage, pickleball courts, landscaping and other amenities **Stauffer Station Park:** Kiosk, bicycle rack and repair center, signage, lighting, landscaping and other amenities

**Summerwood Park:** Playground and landscaping

**Trails:** Repairs, replacements and new connections

Veterans Memorial Park: Shelter, additional parking and other amenities

## FOR MORE INFORMATION, PLEASE VISIT:

KENTWOOD.US/MILLAGE



IMPROVED EXISTING PLAY AREA WITH EDGER AND PATHWAYS

Park Improvement Phase One BOWEN STATION PARK CITY OF KENTWOOD, MICHIGAN





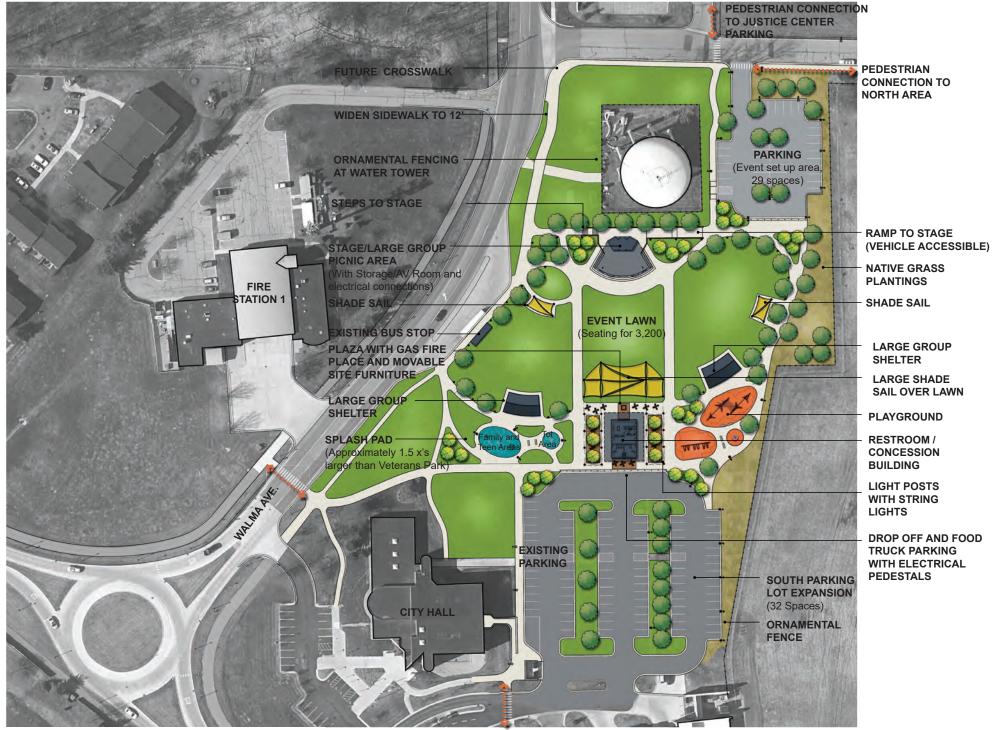


Park Improvement Phase One BURGIS PARK CITY OF KENTWOOD, MICHIGAN






Page 18 of 71



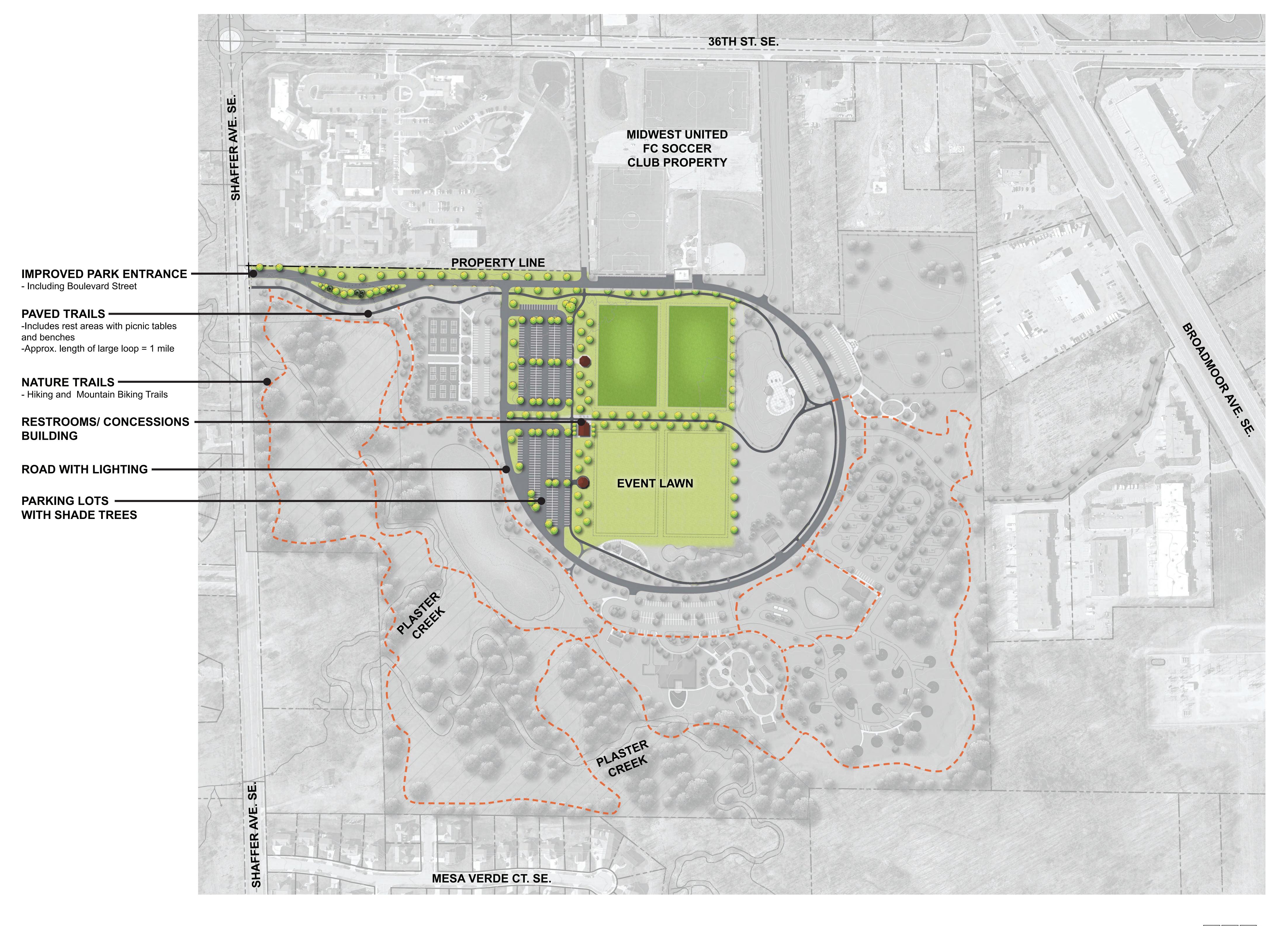
**COMMUNITY GATHERING SPACE - REVISED MASTER PLAN** CITY HALL COMPLEX MASTER PLAN City of Kentwood, Michigan



DATE 11.27.2019 PROJECT NO. 1990

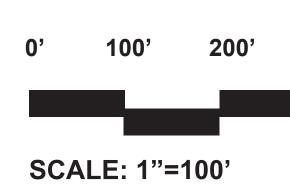
M.C. SMITH ASSOCIATES AND ARCHITECTURAL GROUP, INC. adscape Architecture \* Park & Recreation Planning \* Architec Downtown Planning \* Interior Design \* Sports Facility Plannin S29 Greenwood Avenus S.E. \* East Grand Rapids, MI 4006 616-651-3464 \* FAX: 616-631-3935 \* mosagroup.com

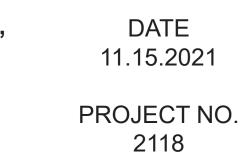




# CONCEPTUAL PLAN - PHASE 1 COVENANT PARK CITY OF KENTWOOD, MICHIGAN





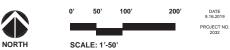




400'



#### Park Improvement Phase One EAST PARIS NATURE PARK CITY OF KENTWOOD, MICHIGAN







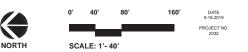
Park Improvement Phasing Plan HOME ACRES PARK CITY OF KENTWOOD, MICHIGAN







Park Improvement Phasing Plan JAYCEE PARK CITY OF KENTWOOD, MICHIGAN







Park Improvement Phasing Plan KELLOGG WOODS PARK CITY OF KENTWOOD, MICHIGAN







### Park Improvement Phase One NORTHEAST PARK CITY OF KENTWOOD, MICHIGAN







Park Improvement Phasing Plan OLD FARM PARK CITY OF KENTWOOD, MICHIGAN



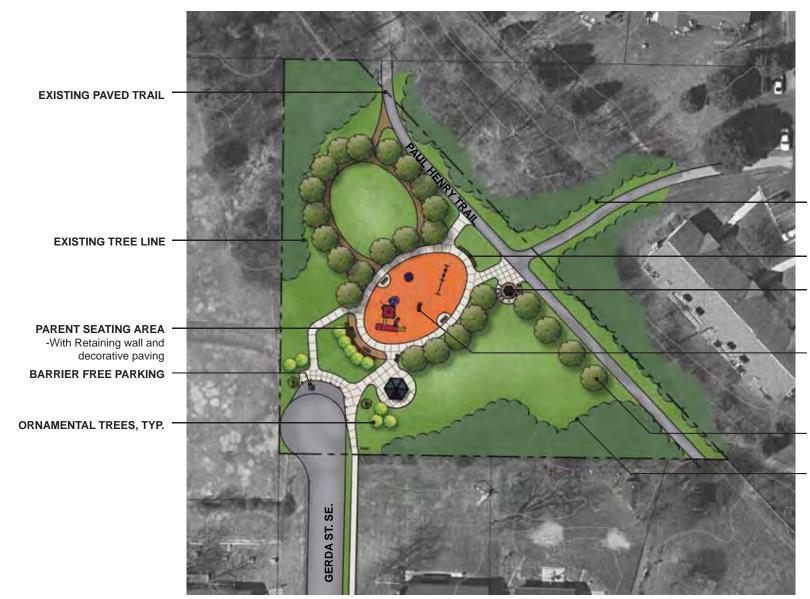




### Park Improvement Phasing Plan **PINEWOOD PARK** CITY OF KENTWOOD, MICHIGAN







CLEAR BRUSH AWAY FROM ACCESS TRAIL -May require easement

SITE WALL

TRAILHEAD PLAZA -Map Kiosk, Bike Racks, Bike Repair Station and Trash Receptacles

#### PLAY AREA

- Barrier Free Components

- Parent Seating Areas

- First Responders Theme

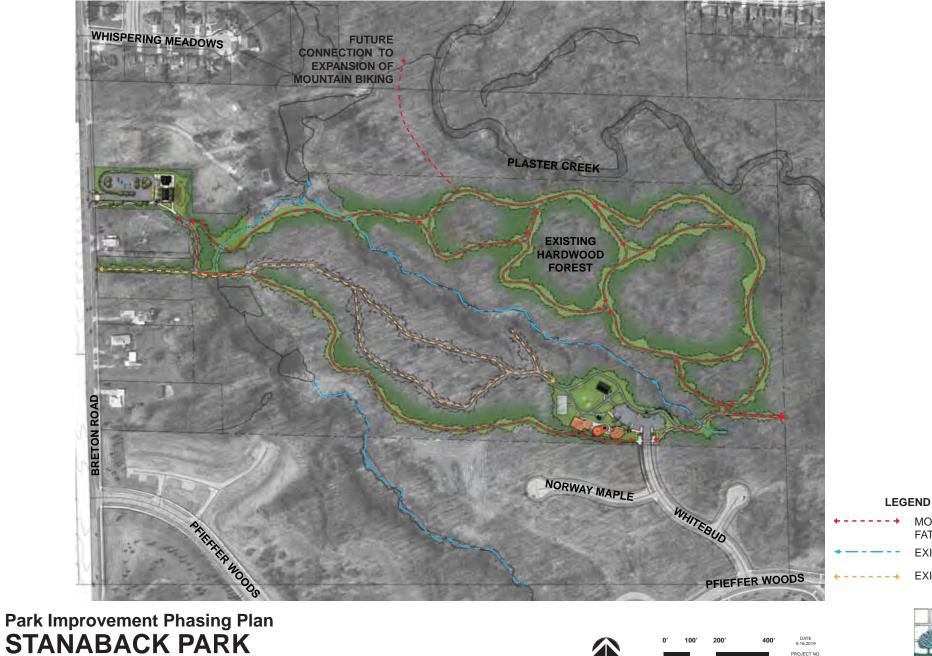
SHADE TREES, TYP.

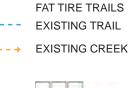
EXISTING TREE LINE, TYP.

Park Improvement Phasing Plan RONDO STATION PARK CITY OF KENTWOOD, MICHIGAN









PROJECT NO. 2032

MOUNTAIN BIKE/



NORTH

SCALE IN FEET

CITY OF KENTWOOD, MICHIGAN



Park Improvement Phasing Plan STANABACK PARK CITY OF KENTWOOD, MICHIGAN



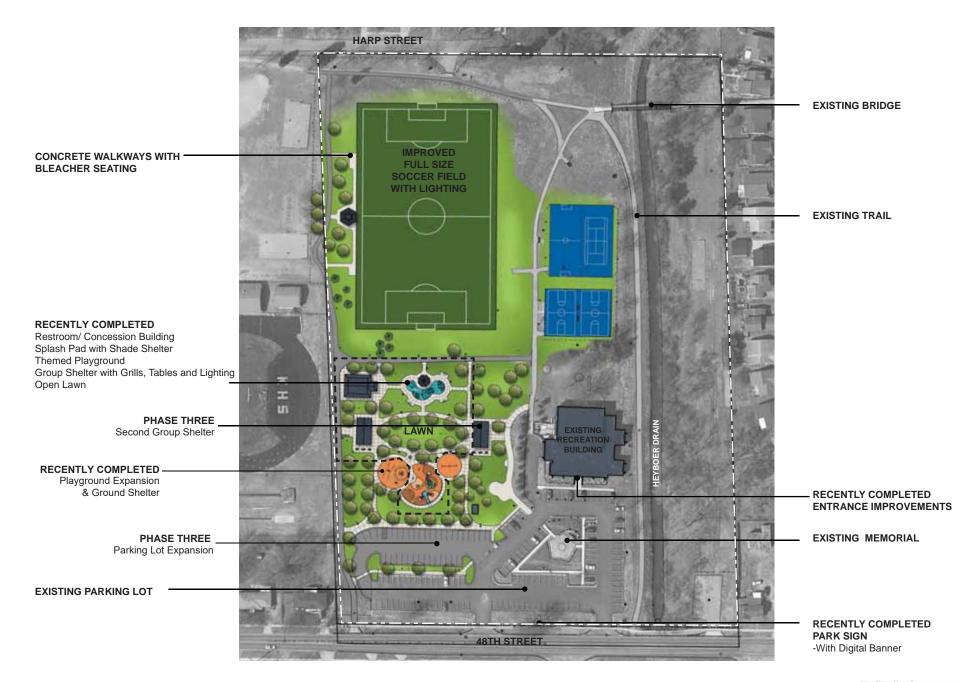




Park Improvement Phasing Plan STAUFFER STATION PARK CITY OF KENTWOOD, MICHIGAN







Park Improvement Phasing Plan VETERANS PARK CITY OF KENTWOOD, MICHIGAN

NORTH SCALE IN FEET

DATE 9.16.2019 PROJECT NO. 2056



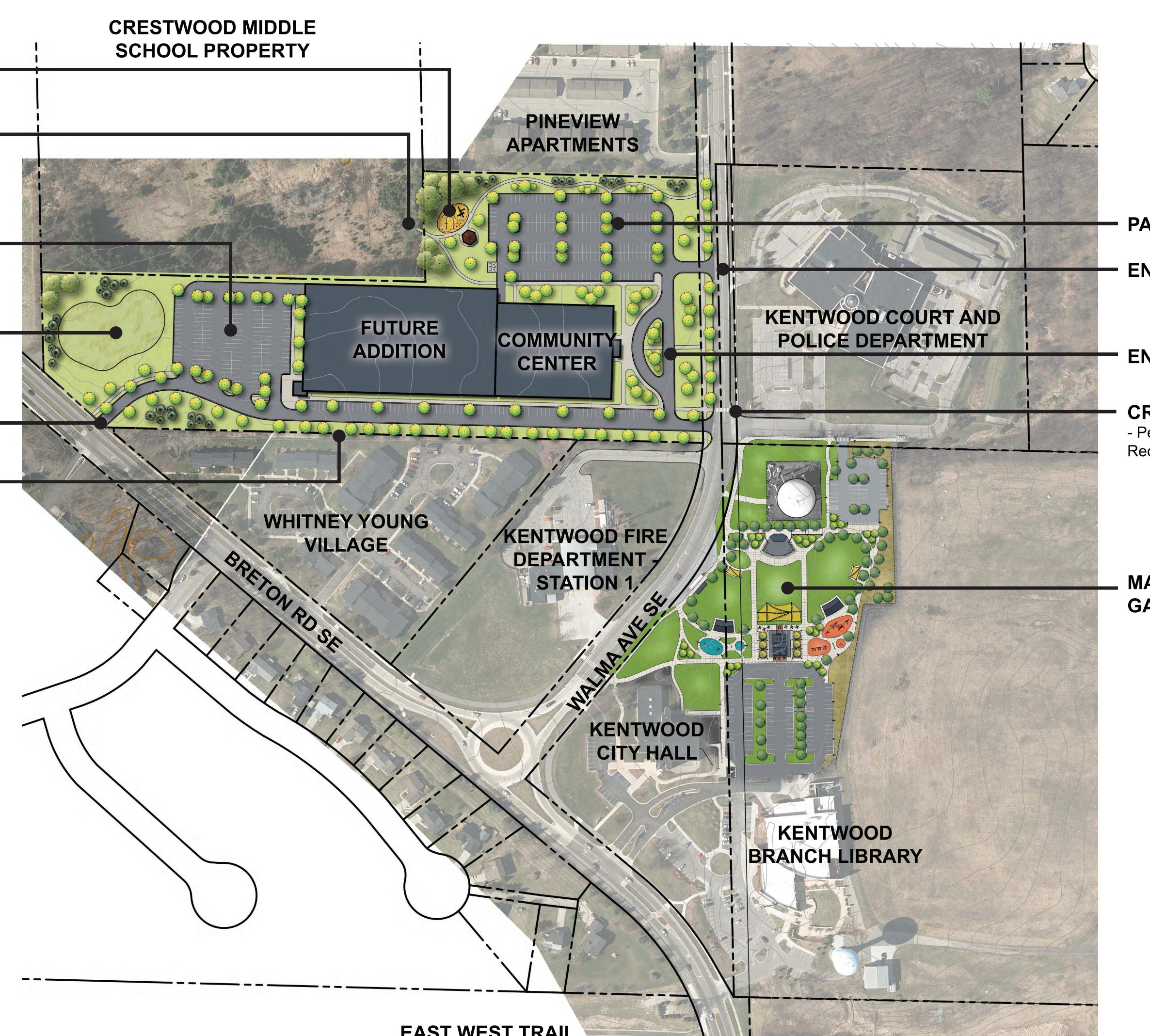
Page 71 of 71

## TOT LOT AND SHADE SHELTER .

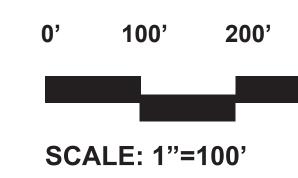
**POSSIBLE TRAIL CONNECTION** - Connecting Recreation Center to Middle School and Pat Patterson Athletic Field

PARKING LOT ———	
DETENTION POND ——	
ENTRANCE DRIVE —— With Signage	
PLANTED BUFFER	

# **CONCEPTUAL PLAN** WALMA PROPERTY **CITY OF KENTWOOD, MICHIGAN**



EAST WEST TRAIL





PARKING LOT

**ENTRANCE DRIVE** 

ENTRANCE DROP OFF

CROSSWALK - Pedestrian connection between **Recreation Center and City Hall Property** 

MASTER PLANNED COMMUNITY **GATHERING SPACE** 





Landscape Architects and Architects EAST GRAND RAPIDS · MICHIGAN